

JANUARY 2026

	17 Sat	New Year's Day	Thu
	18	Bank Holiday (Scotland)	2
	Sun		Fri
	19		3
Wk 4	Mon		Sat
	20		4
	Tue		Sun
	21		5
	Wed	Wk 2	Mon
	22		6
	Thu		Tue
	23		7
	Fri — ———		Wed
	24		8
	Sat		Thu
	25		9
	Sun		Fri
	26		10
Wk 5	Mon		Sat
	27 Tue		11
	_		Sun
	28 Wed	Mr. 2	12 Mon
		Wk3	
	29		13

Starting from the car park at the Newborough Warren Nature Reserve, a woodland habitat for sand-based species and red squirrels, this walk takes forest tracks and a path across the beach to reach the island of Llanddwyn, a tidal island named after St Dwynwen. After passing the conical white lighthouse built in 1873, set amid lava rock outcrops, the walk heads back down the island and along Malltraeth Sands, with sight of many seabirds, before returning through the woods to the start.



Scan code for free walk guide or visit www.countrysidewalks.net or use Walkingworld app. See reverse of cover for details.

DECEMBER 2025

1 28 29 30 31

Wk	Sun	Mon	Tue	Wed	Thu	Fri	Sat	Wk
49		1	2	3	4	5	6	6
50	7	8	9	10	11	12	13	7
51	14	15	16	17	18	19	20	8
52	21	22	23	24	25	26	27	9

EERDIIADV 2026

H	FEBRUARY 2026							
Wk	Sun	Mon	Tue	Wed	Thu	Fri	Sat	
6	1	2	3	4	5	6	7	
7	8	9	10	11	12	13	14	
8	15	16	17	18	19	20	21	
9	22	23	24	25	26	27	28	











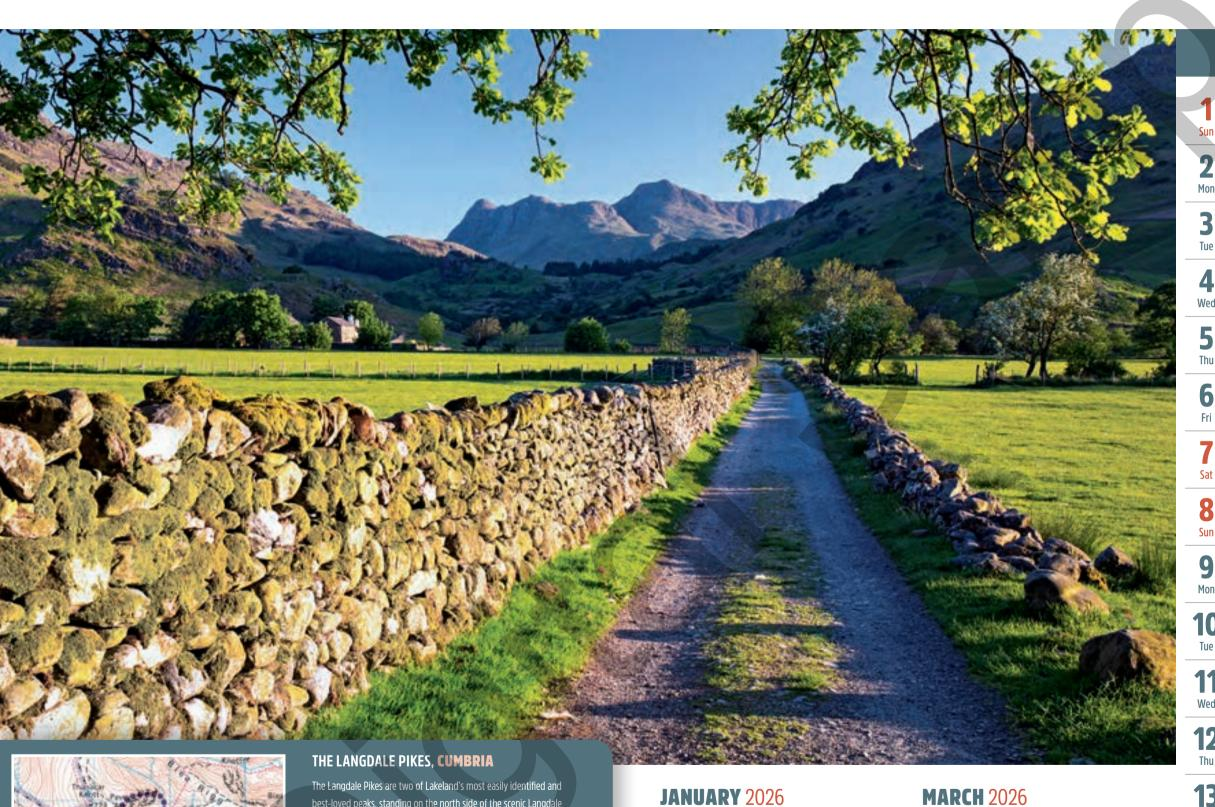
16



Thu

30





FEBRUARY 2026

Sun		17 Tue	
2	Bank Holiday (Eire)	18	
Mon	Wk 6	Wed	
3		19	
Tue		Thu	
4		20	
Wed		Fri	
5		21	
Thu		Sat	
6		22	
Fri		Sun	
7		23	
Sat		Mon	Wk
8		24	
Sun		Tue	
9		25	
Mon	Wk7	Wed	
10		26	
Tue		Thu	
11		27	
Wed		Fri	
12		28	
Thu		Sat	
13			

best-loved peaks, standing on the north side of the scenic Langdale Valley, dominating the skyline. This short but demanding traverse of the Langdale Pikes and Pavey Ark starts from the New Dungeon Ghyll Hotel. It follows Dungeon Ghyll to ascend the summits of Pike of Stickle and Harrison Stickle and over the top of Pavey Ark, followed by a descent past Stickle Tarn, passing the tumbling waterfalls of Stickle Ghyll.



Scan code for free walk guide or visit www.countrysidewalks.net
or use Walkingworld app.
See reverse of cover for details.

Wk	Sun	Mon	Tue	Wed	Thu	Fri	Sat	Wk	Sun	Mon	Tue	Wed	Thu	Fri
1					1	2	3	10	1	2	3	4	5	6
2	4	5	6	7	8	9	10	11	8	9	10	11	12	13
3	11	12	13	14	15	16	17	12	15	16	17	18	19	20
4	18	19	20	21	22	23	24	13	22	23	24	25	26	27
5	25	26	27	28	29	30	31	14	29	30	31			











14

21 28









MARCH 2026

St Patrick's Day (BH NI & Eire	17	St David's Day (Wales)	1
	Tue	ur	Sun
	18	2	2
	Wed		Mon
	19	3	3
	Thu		Tue
	20	1	4
	Fri	•	Wed
	21		5
	Sat		Thu
	22		6
	Sun		Fri
	23	 7	7
Wk13	Mon		Sat
	24	2	8
	Tue		Sun
	25		9
	Wed		Mon
	26	<u> </u>	10
	Thu		Tue
	27	1	11
	Fri		Wed
	20		
	28 Sat		12 Thu
British Summertime start:			
	29 Sun		13

30

31

DOCKEY WOOD, HERTFORDSHIRE

Woodland carpeted by vibrant bluebells is a beautiful sight in spring on this lovely short walk in the 2,000-hectare Ashridge Estate in the Chiltern Hills, which can be enjoyed in all seasons. There is an extensive network of paths and tracks through the estate. This walk starts at the Bridgewater Monument, which is a splendid viewpoint, with a gentle amble through the woods to reach the path along the top of the steep scarp slope overlooking the picturesque village of Aldbury below.



Scan code for free walk guide or visit www.countrysidewalks.net or use Walkingworld app. See reverse of cover for details.

FEBRUARY 2026

Wk	Sun	Mon	Tue	Wed	Thu	Fri	Sat			
6	1	2	3	4	5	6	7			
7	8	9	10	11	12	13	14			
8	15	16	17	18	19	20	21			
9	22	23	24	25	26	27	28			

ADDII 2026

	APRIL 2020									
V	/k	Sun	Mon	Tue	Wed	Thu	Fri	Sat		
1	4				1	2	3	4		
1	5	5	6	7	8	9	10	11		
1	6	12	13	14	15	16	17	18		
1	7	19	20	21	22	23	24	25		
1	8	26	27	28	29	30				



















APRIL 2026

17

Sun

Wed Wk 15

23

24

Fri

10

26

Sat

27

16





Built by the Romans under Emperor Hadrian in AD 122, Hadrian's Wall follows the undulating natural landscape for 73 miles (117km). Starting from the car park at Steel Rigg, this walk along a section of the famous Pennine Way climbs sharply up onto the crags from where there are superb views. It eventually descends to leave the Wall and reach the edge of Wark Forest. After easy walking along farm tracks with views towards Hadrian's Wall across Greenlee Lough, it returns to the start.



Scan code for free walk guide or visit www.countrysidewalks.net or use Walkingworld app.
See reverse of cover for details.

MARCH 2026

Wk	Sun	Mon	Tue	Wed	Thu	Fri	Sat
10	1	2	3	4	5	6	7
11	8	9	10	11	12	13	14
12	15	16	17	18	19	20	21
13	22	23	24	25	26	27	28
14	29	30	31				

MAY 2026

Y		2020	J				
Wk	Sun	Mon	Tue	Wed	Thu	Fri	Sat
18						1	2
19	3	4	5	6	7	8	9
20	10	11	12	13	14	15	16
21	17	18	19	20	21	22	23
22	²⁴ / ₃₁	25	26	27	28	29	30














St George's Day (England)



This fascinating walk starting from Parker's Piece is filled with interest,

passing University buildings and The Backs of the colleges with their manicured lawns leading down to the River Cam. It follows a footpath

along a stream and roads to Trumpington and on to the quaint village

watermeadows alongside the Cam, passing The Backs and viewing the fronts of many colleges, historic churches and the Fitzwilliam Museum.

www.countrysidewalks.net or use Walkingworld app. See reverse of cover for details.

Scan code for free walk guide or visit

of Grantchester with its famous Old Vicarage. The return is through

MAY 2026

	17 Sun		Fri
Wk 2	18 Mon		2 Sat
	19 Tue		3 Sun
	20	Bank Holiday	4
	Wed	Wk 19	Mon
	21 Thu		5 Tue
	22 Fri		6 Wed
	23 Sat		7 Thu
	24 Sun		8 Fri
Bank Holida	25 Mon		9 Sat
	26 Tue		10 Sun
	27 Wed	Wk 20	11 Mon
	28 Thu		12 Tue
	29		13

APRIL 2026

wk Sun Mon Tue Wed Thu Fri Sat 1 2 3 4 **5 6 7 8 9 10 11** 16 **12** 13 14 15 16 17 **18 19** 20 21 22 23 24 **25**

18 26 27 28 29 30

JUNE 2026

wk Sun Mon Tue Wed Thu Fri Sat **1 2 3 4 5 6** ²⁴ 7 8 9 10 11 12 13 25 **14** 15 16 17 18 19 **20** 26 **21** 22 23 24 25 26 **27** 27 **28** 29 30

16



30














JUNE 2026

17	Bank Holiday (Eire)	-1
Wed	n Wk 23	Mon
18		2
Thu		Tue
19		3
Fri		Wed
20		4
Sat	•	Thu
Longest day		
21 Sun		5 Fri
22		6
Mon Wk 26		Sat
23		7
Tue		Sun
24		8
Wed	N Wk 24	Mon
25		9
Thu		Tue
26)	10
Fri		Wed
27	1	11
Sat		Thu
28	<u> </u>	12
Sun		Fri
29 Mon Wk 27		13 Sat
TION WKZ/	•	Jui

walk follows the South West Coast Path towards St Agnes, with stunning views. It passes the well-preserved ruins of the Wheal Coates engine house, built in 1872. The tin mine's shaft sank 146m with tunnels out under the sea. At Trevaunance Cove a path leads into St Agnes, then climbs to the summit of St Agnes Beacon, offering superb panoramas, before descending via a meandering footpath back to Chapel Porth.



Scan code for free walk guide or visit www.countrysidewalks.net or use Walkingworld app. See reverse of cover for details.

Wk	Sun	Mon	Tue	Wed	Thu	Fri	Sat	Wk	Sun	Mon
18						1	2	27		
19	3	4	5	6	7	8	9	28	5	6
20	10	11	12	13	14	15	16	29	12	13
21	17	18	19	20	21	22	23	30	19	20
22	²⁴ / ₃₁	25	26	27	28	29	30	31	26	27

Sat	Wk	Sun	Mon	Tue	Wed	Thu	Fri	Sat
2	27				1	2	3	4
9	28	5	6	7	8	9	10	11
16	29	12	13	14	15	16	17	18
23	30	19	20	21	22	23	24	25
80	31	26	27	28	29	30	31	









16







JULY 2026

17

18

Sun

20

23

24 Fri

	1 Wed			
٦				_
	7			
	_			
	Thu			
	3			
	Fri			
	4			
	Sat			
_				
	5 Sun			
	Sun			
_	Juli			
	6			
	_			
	Mon			١
	7			
	7			
	Tue			
_				
	8			
	Wed			
-				_
	g			
	Thu			
_	illu			

27

28

16



COUNTRYSIDE WALKS



JUNE 2026

27 28 29 30



wk Sun Mon Tue Wed Thu Fri Sat

7 8 9 10 11 12 13

25 **14** 15 16 17 18 19 20

26 **21** 22 23 24 25 26 **27**

1 2 3 4 5 6





wk Sun Mon Tue Wed Thu Fri Sat

2 3 4 5 6 7 8

9 10 11 12 13 14 **15**

16 17 18 19 20 21 22

35 ²³/₃₀ ²⁴/₃₁ 25 26 27 28 29

AUGUST 2026





This walk starts from Kettlewell, a 13th century market town and a lead mining centre in the 18th to 19th centuries. Its three ancient inns were former stagecoach stops. It follows the Dales Way along the River Wharfe and climbs gradually on an old pack-horse route, then ascends steeply to the summit of Great Whernside (704m). With its gritstone cap over a limestone base, it is one of the finest and highest peaks of the Yorkshire Dales. The walk descends via footpaths to Kettlewell.



Scan code for free walk guide or visit See reverse of cover for details.





1 Sat		17 Mon	
2 Sun		18 Tue	
3 Mon	Bank Holiday (Scotland & Eire) Wk 32	19 Wed	
4 Tue		20 Thu	
5 Wed		21 Fri	
6 Thu		22 Sat	
7 Fri		23 Sun	
8 Sat		24 Mon	
9		25	

10

Wk 33

28

13 Thu

31

Wed

27

30

16



Stob Dearg (the 'Red Peak') is one of the summits of Buachaille Etive Mor (1,021m), the iconic, rugged pyramid-shaped mountain at the entrance to Glen Coe. Starting from Altnafeadh on the A82, it involves a challenging climb through the defences of the NE face, Curved Ridge, classed as an easy rock climb or a hard scramble, but only for experienced rock climbers. The descent route is much easier and is a popular and well-used alternative for walkers going up Buachaille Etive Mòr.



Scan code for free walk guide or visit www.countrysidewalks.net or use Walkingworld app. See reverse of cover for details.

JULY 2026

Wk	Sun	Mon	Tue	Wed	Thu	Fri	Sat
27				1	2	3	4
28	5	6	7	8	9	10	11
29	12	13	14	15	16	17	18
30	19	20	21	22	23	24	25
31	26	27	28	29	30	31	

CEDTEMBED 2026

Wk	Sun	Mon	Tue	Wed	Thu	Fri	Sat
36			1	2	3	4	5
37	6	7	8	9	10	11	12
38	13	14	15	16	17	18	19
39	20	21	22	23	24	25	26
40	27	28	29	30			











Bank Holiday (excl. Scotland)





		1 Tue	
		2 Wed	
		3 Thu	
		4 Fri	
Wk 39		5 Sat	
		6 Sun	
	Wk 37	7 Mon	
		8 Tue	
		9 Wed	
		10 Thu	•
		11 Fri	
		12	•

Starting from the charming village of Alfriston, passing the half-timbered 14th century Old Clergy House, restored by the National Trust, this bracing walk climbs onto the Sussex Downs with splendid panoramic views. It descends to sea-level to join the South Downs Way at Cuckmere Haven and the dramatic Seven Sisters cliffs, then follows the river from its estuary, diverting through the Seven Sisters Country Park and Friston Forest to rejoin the river in a gentle return to Alfriston.



Scan code for free walk guide or visit www.countrysidewalks.net or use Walkingworld app. See reverse of cover for details.

AUGUST 2026

Wk	Sun	Mon	Tue	Wed	Thu	Fri	Sat	Wk	Sun
31							1	40	
32	2	3	4	5	6	7	8	41	4
33	9	10	11	12	13	14	15	42	11
34	16	17	18	19	20	21	22	43	18
35	²³ / ₃₀	²⁴ / ₃₁	25	26	27	28	29	44	25

OCTOBER 2026

t	Wk	Sun	Mon	Tue	Wed	Thu	Fri	Sat
	40					1	2	3
	41	4	5	6	7	8	9	10
	42	11	12	13	14	15	16	17
2	43	18	19	20	21	22	23	24
	44	25	26	27	28	29	30	31













Sun





OCTOBER 2026

17	
Sat	
18	
Sun	
10	
Mon	Wk 43
20	
Tue	
21	
Wed	
22	
Thu	
72	
Fri	
24	
	British Summertime ends
	Bank Holiday (Eire)
Mon - —————	Wk 44
27	
Tue	
28	
Wed	
	18 Sun 19 Mon 20 Tue 21 Wed 22 Thu 23 Fri 24 Sat 25 Sun 26 Mon 27 Tue 28

29

30

31

GOLDEN CAP, DORSET

This walk follows the South West Coast Path and inland paths and lanes across undulating open farmland. It takes in a section of the spectacular Jurassic Coast, climbing to the top of Golden Cap, the iconic 191m hill whose name derives from the distinctive golden greensand rock at the top. The base of the cliff is covered with big boulders and is popular with fossil collectors. The start and finish are the NT Stonebarrow Hill car park with the village of Seatown as the halfway point.



Scan code for free walk guide or visit www.countrysidewalks.net or use Walkingworld app. See reverse of cover for details.

SEPTEMBER 2026

W	c Sun	Mon	Tue	Wed	Thu	Fri	Sat	W
36			1	2	3	4	5	4
37	6	7	8	9	10	11	12	4
38	13	14	15	16	17	18	19	4
39	20	21	22	23	24	25	26	4
40	27	28	29	30				49

NOVEMBER 2026

			1111		2020	,			
Sat	Wk	Sun	Mon	Tue	Wed	Thu	Fri	Sat	
5	45	1	2	3	4	5	6	7	
12	46	8	9	10	11	12	13	14	
19	47	15	16	17	18	19	20	21	
26	48	22	23	24	25	26	27	28	
	49	29	30						

















NOVEMBER 2026

1		17	
Sun		Tue	
2		18	
Mon	Wk 45	Wed	
3		19	
Tue		Thu	
4		20	
Wed		Fri	
5		21	
Thu		Sat	
6		22	
Fri		Sun	
7		23	
Sat		Mon	Wk
8		24	
Sun		Tue	
9		25	
Mon	Wk 46	Wed	
10		26	
Tue		Thu	
11		27	
Wed		Fri	
12		28	
Thu		Sat	
13		29	

Mam Tor is called the 'Shivering Mountain' as its horizontal layers of shale and gritstone are constantly being eroded, causing landslips. This walk climbs from Castleton village, past Peak, Speedwell and Treak Cliff Caverns to the base of Mam Tor and the Blue John Mine. A steep path leads to the summit of Mam Tor, with fine views of the Castleton and Edale valley and the Kinder plateau. The path follows the 3km ridge to Lose Hill, descending to the valley below and back to Castleton.



Scan code for free walk guide or v
www.countrysidewalks.net
or use Walkingworld app.
See reverse of cover for details. Scan code for free walk guide or visit

OCTOBER 2026

Wk	Sun	Mon	Tue	Wed	Thu	Fri	Sat	Wk	Sun	Mon	Tue	Wed	Thu	Fri	S
40					1	2	3	49			1	2	3	4	5
41	4	5	6	7	8	9	10	50	6	7	8	9	10	11	1
42	11	12	13	14	15	16	17	51	13	14	15	16	17	18	1
43	18	19	20	21	22	23	24	52	20	21	22	23	24	25	2
44	25	26	27	28	29	30	31	53	27	28	29	30	31		







DECEMBER 2026













DECEMBER 2026

	17 Thu		Tue
	18 Fri		2 Wed
	19 Sat		3 Thu
	20 Sun		4 Fri
Shortest da	21 Mon		5 Sat
	22 Tue		6 Sun
	23 Wed	Wk 50	7 Mon
	24 Thu		8 Tue
Christmas Da	25		9 Wed
Boxing Da	26 Sat		10 Thu
	27 Sun		11 Fri
Bank Holida Wk 5:	28 Mon		12 Sat
***************************************	29		13

30

Wed

31

This walk starts in the picturesque village of Castle Combe, viewed here on a snowy day. The village of mellow stone houses lies in a deep hollow leading down to the river. The walk crosses a golf course, then follows paths and lanes to the large Lugbury Long Barrow. After passing through the hamlets of Nettleton and West Kington with its church, it returns over fields to an old stone footbridge. A track through woodland and a road lead to the wood above Castle Combe and the finish.



Scan code for free walk guide or visit www.countrysidewalks.net or use Walkingworld app.
See reverse of cover for details.

NOVEMBER 2026

Wk	Sun	Mon	Tue	Wed	Thu	Fri	Sat
45	1	2	3	4	5	6	7
46	8	9	10	11	12	13	14
47	15	16	17	18	19	20	21
48	22	23	24	25	26	27	28
49	29	30					

JANUARY 2027

J	JANUARY 2027									
Wk	Sun	Mon	Tue	Wed	Thu	Fri	Sat			
53						1	2			
1	3	4	5	6	7	8	9			
2	10	11	12	13	14	15	16			
3	17	18	19	20	21	22	23			
4	²⁴ / ₃₁	25	26	27	28	29	30			












16

Wed



This Countryside Walks calendar includes free walk guides and routes from the country's premier online walks publisher Walkingworld.com



You can use the Walkingworld app (once you have registered for free at www.countrysidewalks.net) to download complete route details and Ordnance Survey maps to guide you on your walk.

The 12 walks guides are available free to all calendar recipients. If you are a keen walker you may be interested in becoming a member of Walkingworld, where you will be able to download over 7000 guided walks and maps. The voucher code below entitles you to a £3 discount off full membership.



HOW TO GET YOUR FREE WALKS GUIDES



- Visit www.countrysidewalks.net or scan the QR code and select the image of the 2026 calendar.
- Follow the link to register for free with Walkingworld.
- To view and navigate the walk on your mobile device, download the Walkingworld app (Android/iOS) and use your registration details to log in.
- In the Walkingworld app enter the walk number printed on the calendar leaf in the search box, scroll down the page and select 'View full details' to download the guide and maps to your device.
- 6 Alternatively, view and download a complete walk and guide map from www.countrysidewalks.net to your computer.
- 6 GPS (.gpx) files are available from both the app and the website to use in other navigation apps and devices.